Geographic Data Science

Types of W

Dani Arribas-Bel

What is a neighbor?

A neighbor is "somebody" who is:

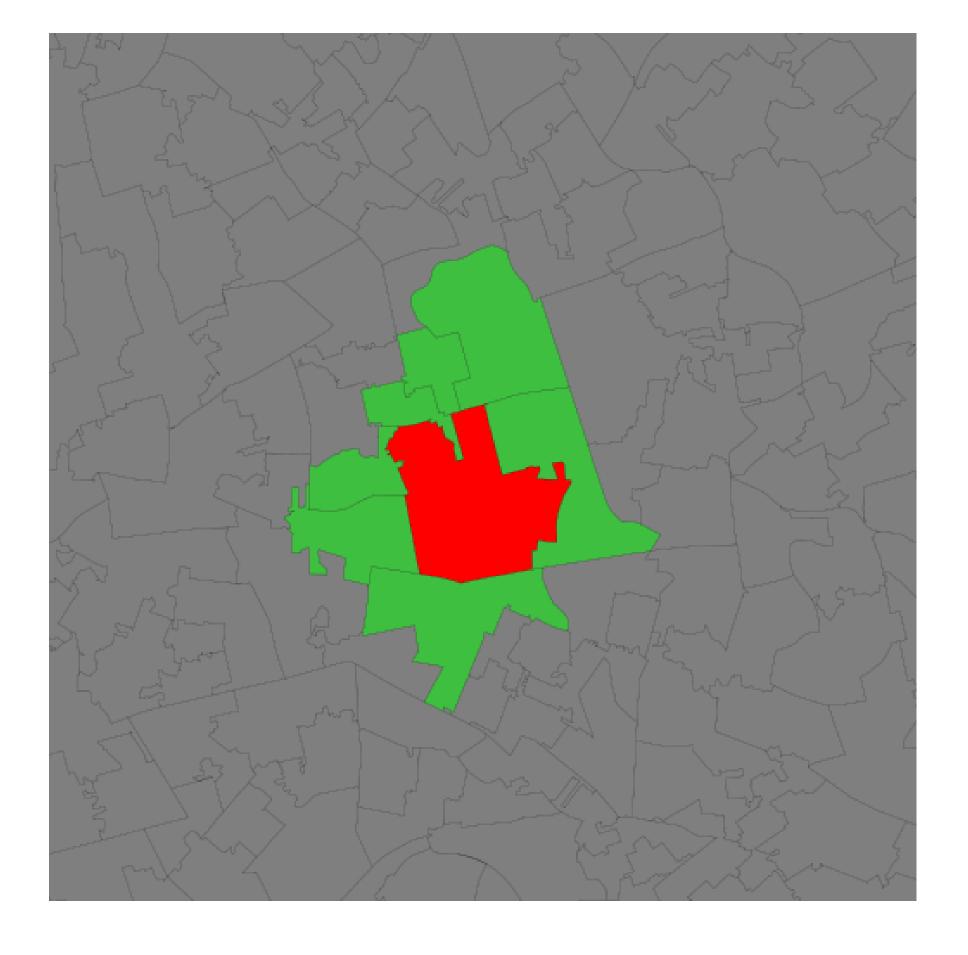
- Next door \rightarrow Contiguity-based Ws
- Close \rightarrow Distance-based Ws
- In the same "place" as us → Block weights
- •

See Anselin & Rey (2014) for an in-detail discussion and more types of W.

Contiguity-based weights

Sharing boundaries to any extent

- Rook
- Queen
- •

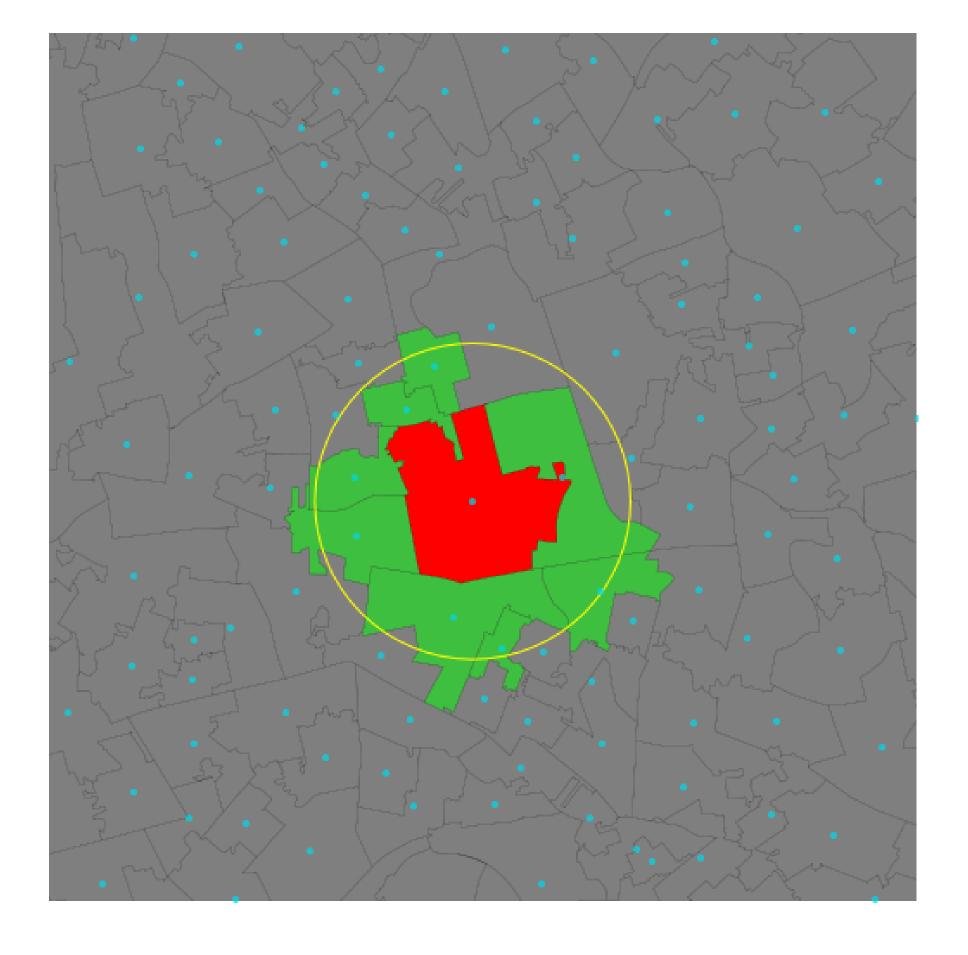


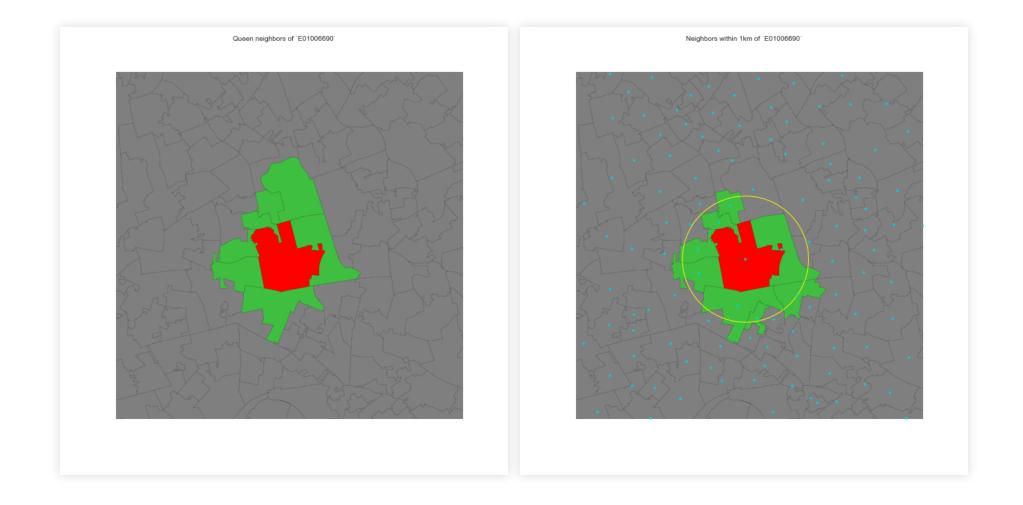
Distance-based weights

Weight is (inversely) proportional to distance between observations

- Inverse distance (threshold)
- KNN (fixed number of neighbors)

•





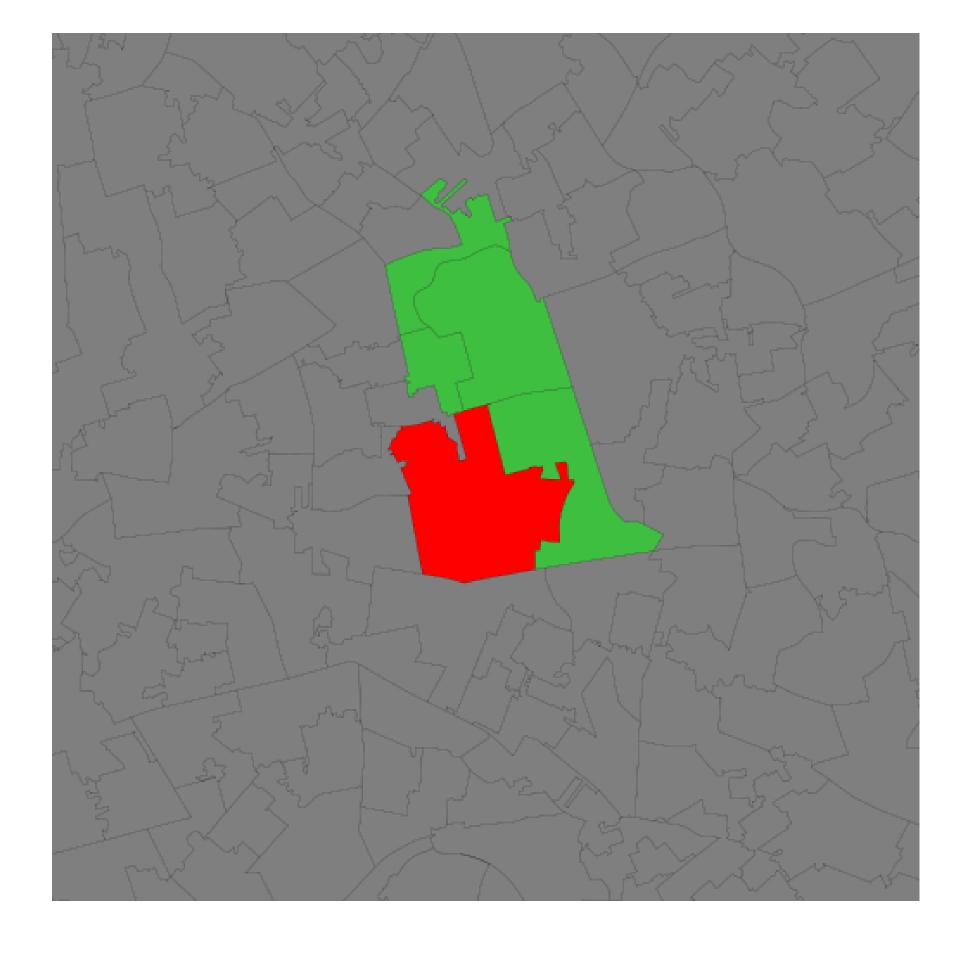
Block weights

Weights are assigned based on discretionary rules loosely related to geography

For example:

- LSOAs into MSOAs
- Post-codes within city boundaries
- Counties within states

•



How much of a neighbor?

No neighbors receive zero weight: $w_{ij} = 0$

Neighbors, it depends, w_{ij} can be:

Choice of W

Should be based on and reflect the underlying channels of interaction for the question at hand.

Examples:

- Processes propagated by inmediate contact
 (e.g. disease contagion) → Contiguity weights
- Accessibility → Distance weights
- Effects of county differences in laws → Block weights

Standardization

In some applications (e.g. spatial autocorrelation) it is common to *standardize W*

The most widely used standardization is **row-based**: divide every element by the sum of the row: where w_i is the sum of a row.



A course on Geographic Data Science by Dani Arribas-Bel is licensed under a Creative Commons Attribution-ShareAlike 4.0 International License.